Development of a Tablet as Input Device for Respondents in a Collaborative Approach to CAPI Interviewing

Chris Schlapper

University of Wisconsin Survey Center May 19, 2014

© 2014. Materials may not be reproduced without permission of the author.





- CAPI pilot study
- Measure respondent experiences in, knowledge of, and perceptions about a large number of communities across the Chicago metropolitan area



Trial PAPI Study

- Conducted by the client
- Paper maps of the Chicago area
 - Custom-designed by the client
 - Show only selected features including major roads, neighborhood and township boundaries
 - Two separate maps
 - Chicago neighborhoods
 - Greater Chicago area
- Respondents indicated their answers on the maps
- Used different-colored pens to respond to each question



Trial PAPI Study: Findings

- Paper maps large and unwieldy
- As interview progressed, maps became increasingly difficult to read
- Responses were difficult to modify
- Challenges in gathering and quantifying responses
- Conclusion
 - Explore using an electronic version of the maps
 - Develop Dynamic Tablet Screen Maps (DTSM)



DTSM: Required Functionality

- Electronic mapping tool to replace paper maps
- Respondents submit answers to geospatial survey questions
- Runs on a tablet device
- Wi fi connection to the interviewer laptop
- Interact with a CAPI survey instrument
 - Bi-directional data flow
 - Gather and import data from respondent into the survey instrument
 - Display data from the survey instrument



- Iterative, exploratory development process
- Independent of specific survey instrument
 - Generically-defined interface
 - Set of communication protocols
 - Able to connect with any survey instrument
- Perform feasibility testing
- Continue refinement



- Similar to the Viewer in WiscMoms CAPI study
 - Web application on a tablet device
 - Wi fi connection to CAPI survey instrument
 - Dynamically populated data grids with survey data as they were collected by an interviewer
 - Tablet data read-only
 - Respondents review and confirm the data
- DTSM New Functionality
 - Respondents indicate their answers on the tablet device
 - Answers load directly into the survey instrument



Laptop



- Used by the interviewer
- CAPI survey instrument
 - CASES 5.5
- Wi fi hotspot
 - Connectify program
 - Encrypted, password protected
 - Internet access restricted
- IIS Web Server
- Custom web application
- MySQL database
- Map server



Tablet - DTSM



- Used by the respondent
- Wi fi connection to laptop
- Web browser
- Display maps as web pages
- Accept respondent input
- IPad
- Safari web browser



- Display map
 - Set initial zoom level, focus point, and previously given answers
- Interactive with respondent
 - Navigate and change zoom levels
 - Select and remove geographic points (pin)
 - Select pre-defined regions (highlight)
 - Display region name on selection
 - Submit responses to survey instrument





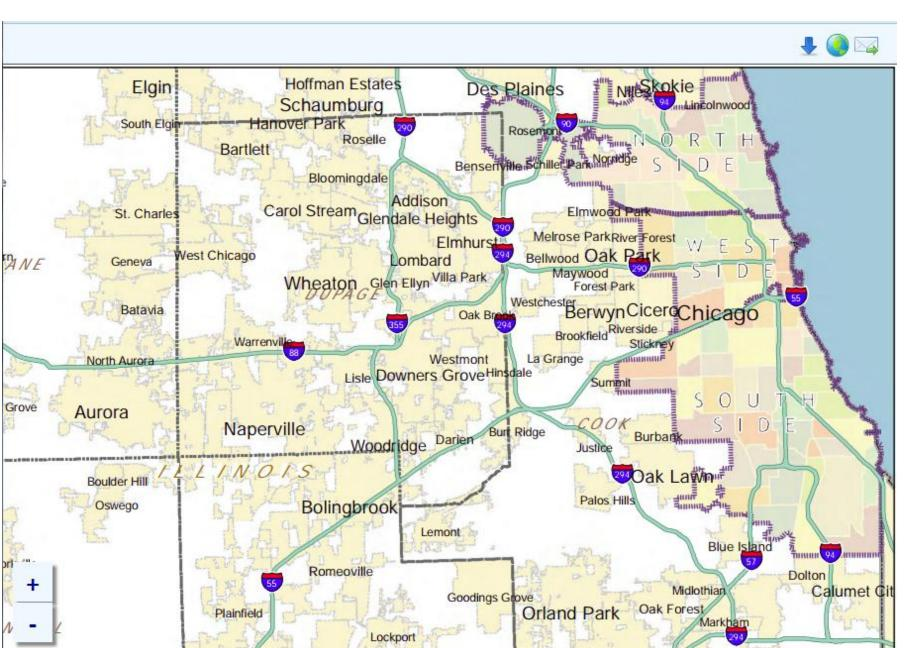
- Indicate a geographic region outside the defined area
- Review summary of prior questions and answers
- Watch for and respond to commands from the survey instrument
- Send data and commands to the survey instrument
 - Import answers into its native data structure
 - Display answers to interviewer
 - Confirm and conduct probes



- Web application
- Electronic Version of the paper maps
 - Map rendered as an HTML image
 - Define sub-regions respondent can tap to select
 - HTML hotspot objects
 - Circles, rectangles, or polygons
 - Build a data structure to store those region definitions







nuctal Lawn

Tinlov Dar

Established

- Proof-of-concept
- Core functionality was sound
- Intuitive interface

Challenges

- Time calculating the regional boundaries
- Uncertain boundary lines
- Independent from geospatial coordinates
- Considerable set-up effort to expand to other metropolitan areas
 - Creating new base maps



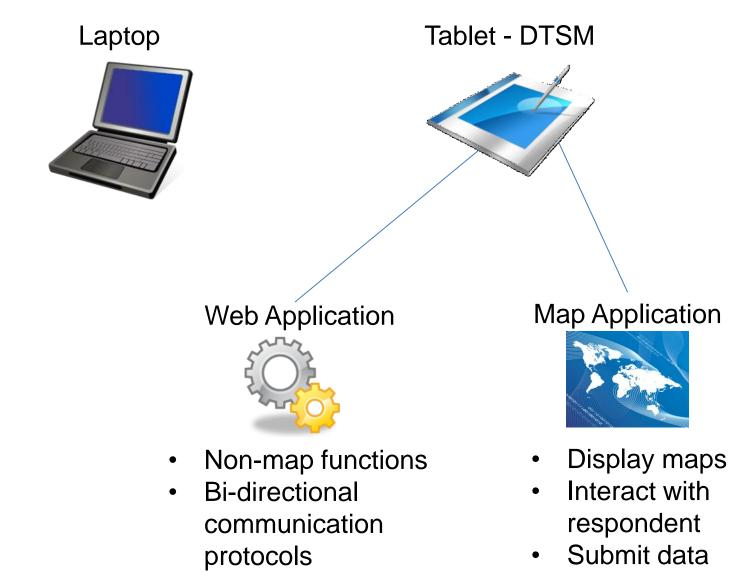
Implementing DTSM: Option 2

- Online mapping technology
 - Google Maps API
 - Bing Map API
 - Map Box Streets
 - Open Streets Map
- Cartographic boundary files
 - Neighborhoods, cities, county
 - Replace manually-defined regions
 - Free to use
- Geospatial coordinates
- Less effort to expand into other metropolitan areas



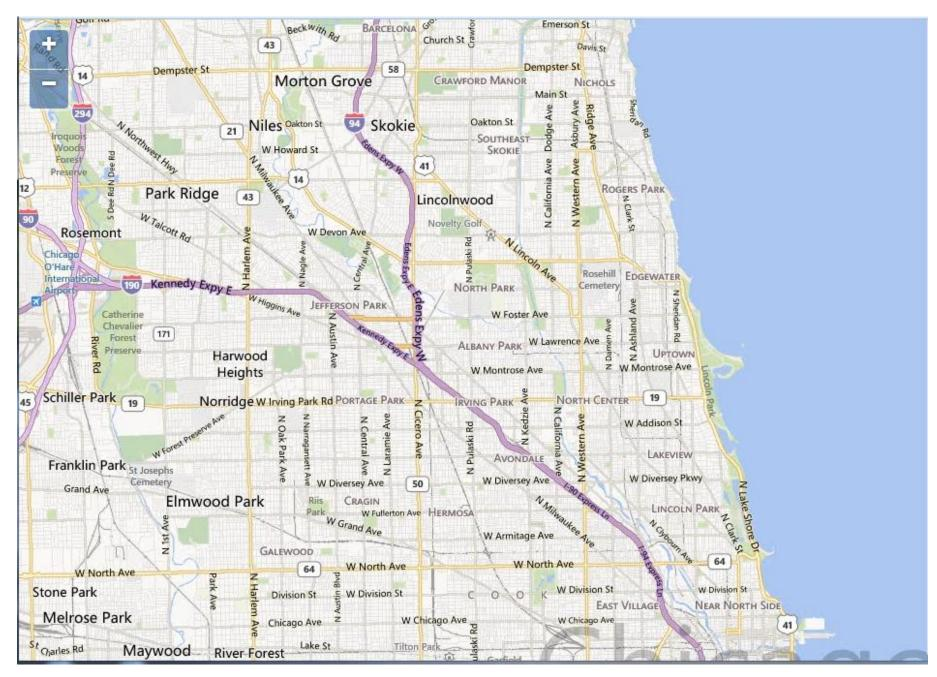
- Additional developer
 - Implement online mapping
- Utilize existing web application codebase
 - Expand to work with new mapping technology

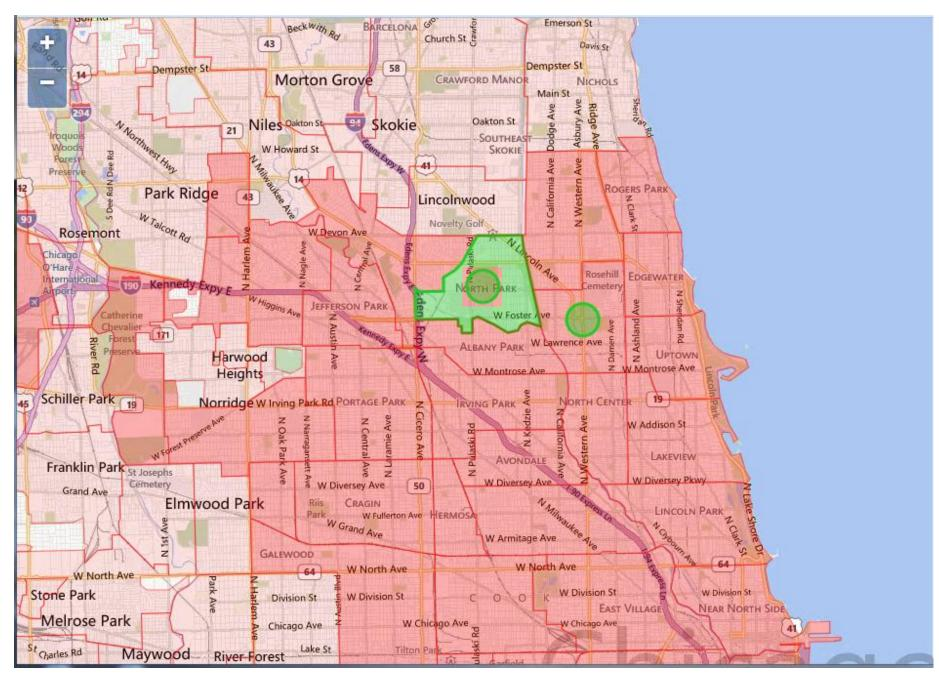




• Reusable codebase for future projects

UWSCONSIN UNIVERSITY « WISCONSIN SURVEY CENTER





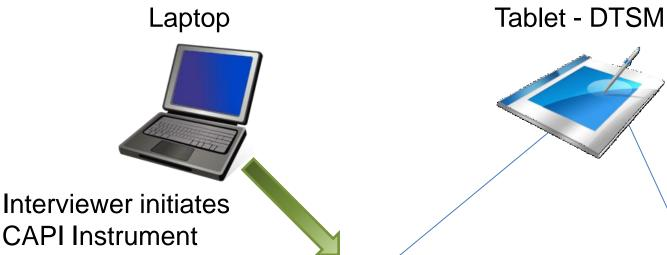


- Programmed using
 - Javascript and HTML
 - PHP
- GeoJSON as a communication standard
- Map Box Streets
 - Preferred look and feel
 - Offline version of mapping tiles
 - Eliminate the need for an active internet connection during the interview

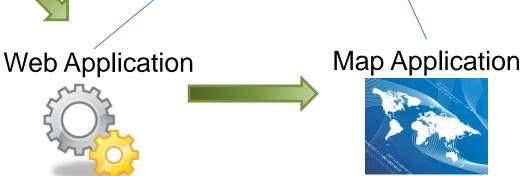


- Programmed using
 - Javascript and HTML
 - PHP
- GeoJSON as a communication standard
- Communication processes
 - Text files
 - Initiate actions
 - Between survey instrument and web application
 - Data exchange layouts
 - Transfer data and map behavior settings
 - Between web application and the map application





- Create text file command
- 100031|3a



- Listen and retrieve text file changes
- Query database
 - Related geographic data points
 - Map behavior settings
- Create data exchange command





- Define data flow from Web Application to Map Application
- Layout
 - Map Settings
 - Initial focus and zoom level
 - Display associated geographic data
 - Non-editable reference points/regions
 - Editable answers to current question





- Layout (cont.)
 - Map Behavior Settings
 - Configured by question
 - Disable navigation
 - Disable zoom
 - Select either points or regions
 - Single or multi-select points/regions





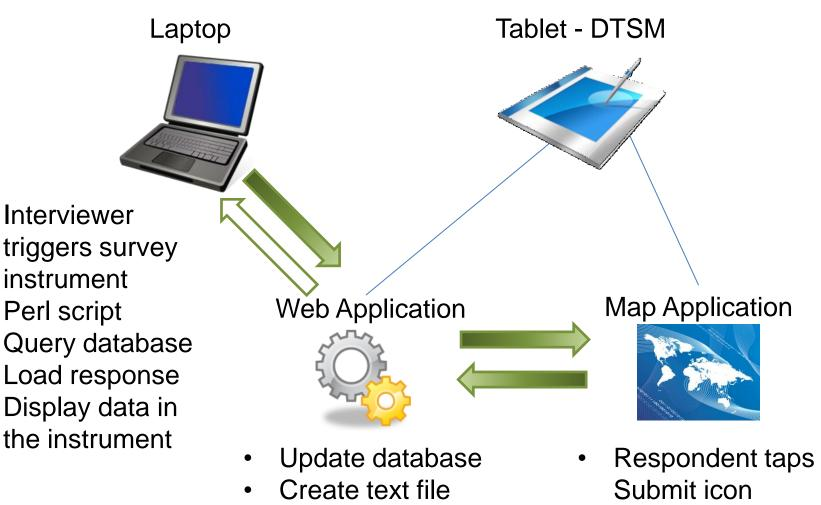
- Design Decisions for Map Behavior Settings
 - Question matrix
 - Programmed behaviors not questions
 - Abstracted all possible behaviors
 - Document behaviors by question
 - MySQL database table
 - Flexibility during feasibility testing
 - Add or remove questions
 - Modify behaviors





3a|Residential History|{"type":"FeatureCollection","features":[{"type":"Feature" ,"properties":{"NAME":"LOOP","AREA_DESC":"community"},"g eometry":{"type":"Point","coordinates":[-9754520.1292357,5141274.2707373]}}]}|6|0|{"type":"FeatureC ollection","features":[{"type":"Feature","properties":{"NAME":"L OOP","AREA_DESC":"community"},"geometry":{"type":"Point", "coordinates":[-9754520.1292357,5141274.2707373]}}]}|point|1|1|1|0





command

100031|3a

 Create data exchange command



٠



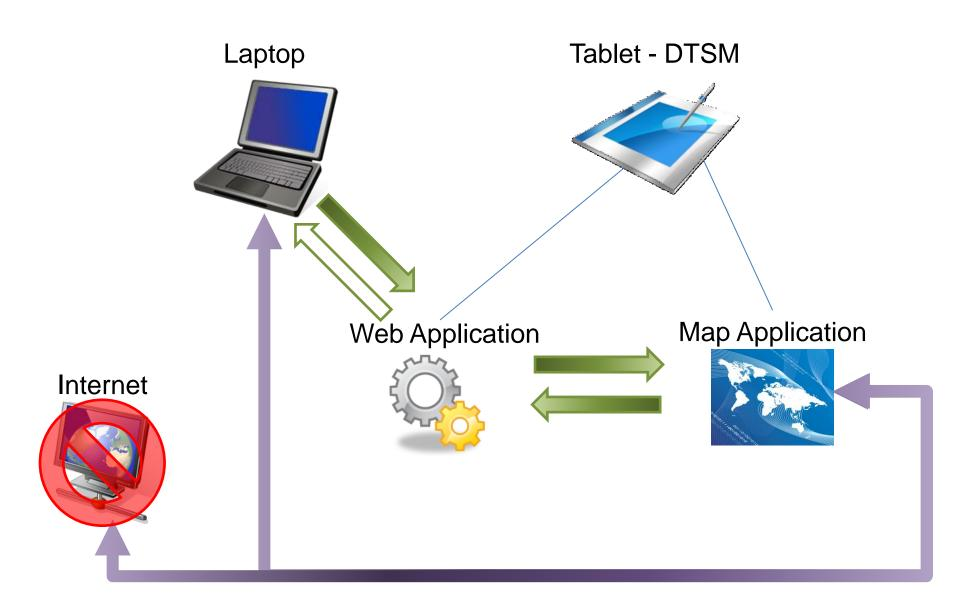
- Define data flow from Map Application to Web Application
- Layout
 - Question variable
 - Respondent-selected points/regions in GeoJSON format
 - Timestamps when each point/region was selected
 - Zoom levels when each point/region was selected
 - Center point of the map when each point/region was selected





1|{"type":"FeatureCollection","features":[{"type":"Feature","prop erties":{"NAME":"LOOP","AREA_DESC":"community"},"geome try":{"type":"Point","coordinates":[-9754520.1292357,5141274.2707373]}}]}1280296860145|6||{" type":"FeatureCollection","features":[{"type":"Feature","properti es":{"NAME":"LOOP","AREA_DESC":"community"},"geometry" :{"type":"Point","coordinates":[-9754520.1292357,5141274.2707373]}}]







Challenges

- Split functionality increases software complexity
- Coordinate software development effort
- Establish data communication protocols
- Boundary Layer File customization
 - Regional names more visible
- Off-line map server



Benefits

- Experienced map developer
- Standard look and feel to the maps
- Expandable to new regions
- Geospatial data results
- Adaptable to future projects

Chicago Maps: Summary

- Continue developing use of tablet device within CAPI studies
- Receive and import data from the respondent
- Future Steps
 - Complete integration between the DTSM components
 - Implement the offline map tiles
 - Finalize and program survey instrument
 - Perform feasibility testing and adapt the software tools



Acknowledgements

- Dr. Michael Bader
- Steve Bochte
- Dr. Kyle Crowder
- Brendan Day
- Kerryann DiLoreto
- Dr. Matthew Dunbar
- Dr. Jen Dykema
- Kelly Elver
- Andrea Fischer
- Dr. Maria Krysan
- Dr. Nora Cate Schaeffer



- John Stevenson
- Eric White

Thank you!

For copies of this presentation or more information, please contact me at cschlapper@ssc.wisc.edu

Please visit us at www.uwsc.wisc.edu

© 2014. Materials may not be reproduced without permission of the author.



